
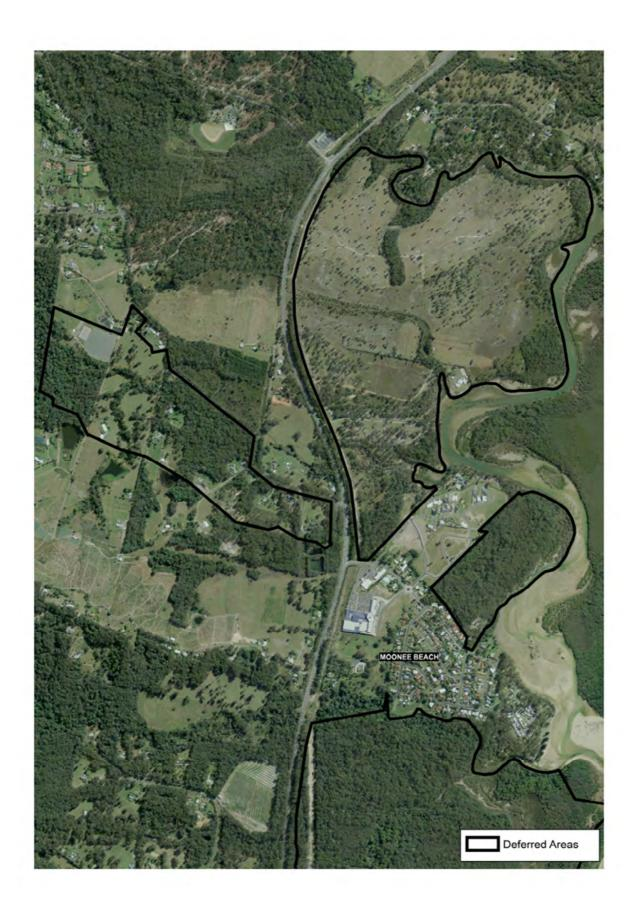
APPENDIX A

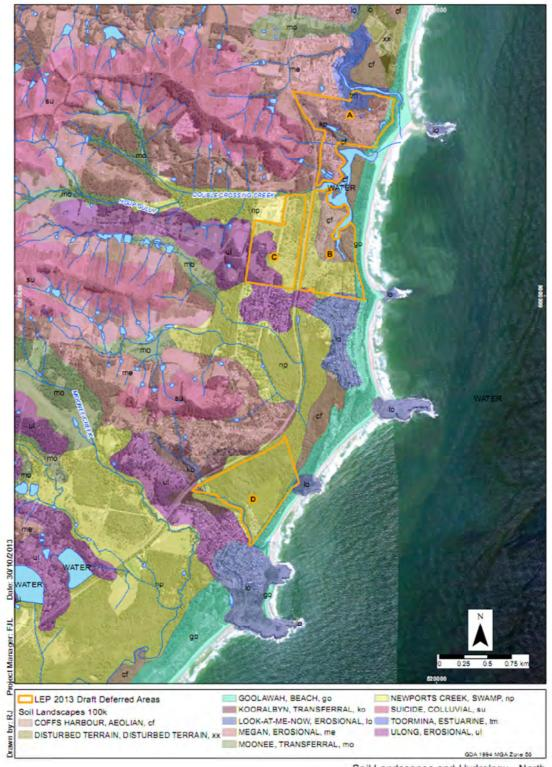
Additional Maps

ATT1A Additional Maps









Soil Landscapes and Hydrology - North

Coffs Harbour - Desktop Aboriginal Heritage Assessment



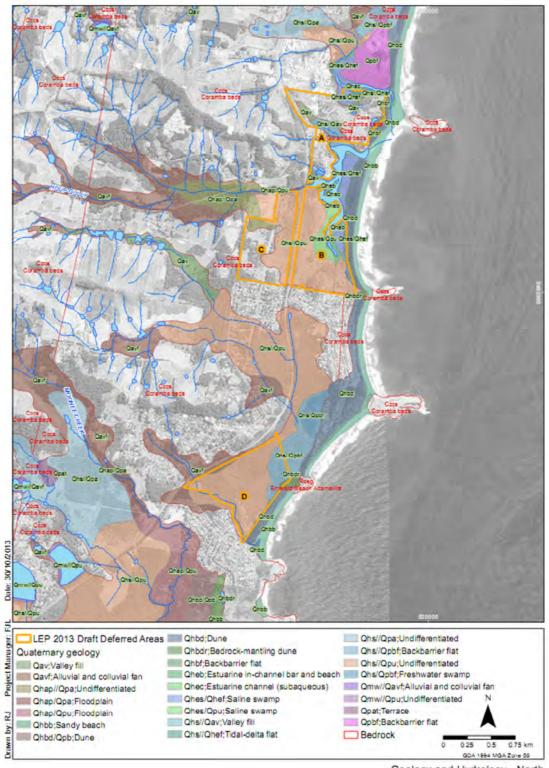


Soil Landscapes and Hydrology - South

Coffs Harbour - Desktop Aboriginal Heritage Assessment



FIGURE 7

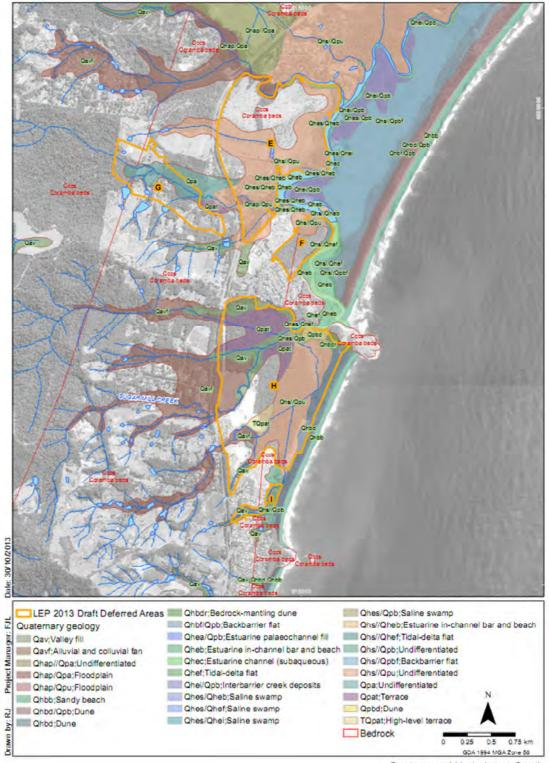


Geology and Hydrology - North

Coffs Harbour - Desktop Aboriginal Heritage Assessment



FIGURE 8

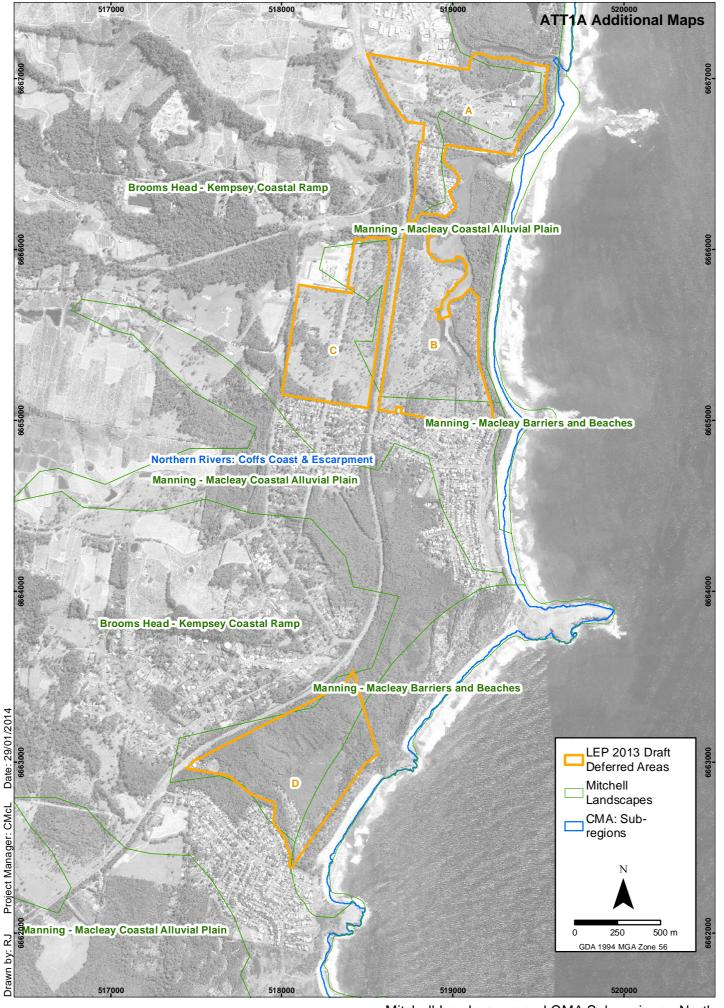


Geology and Hydrology - South

Coffs Harbour - Desktop Aboriginal Heritage Assessment

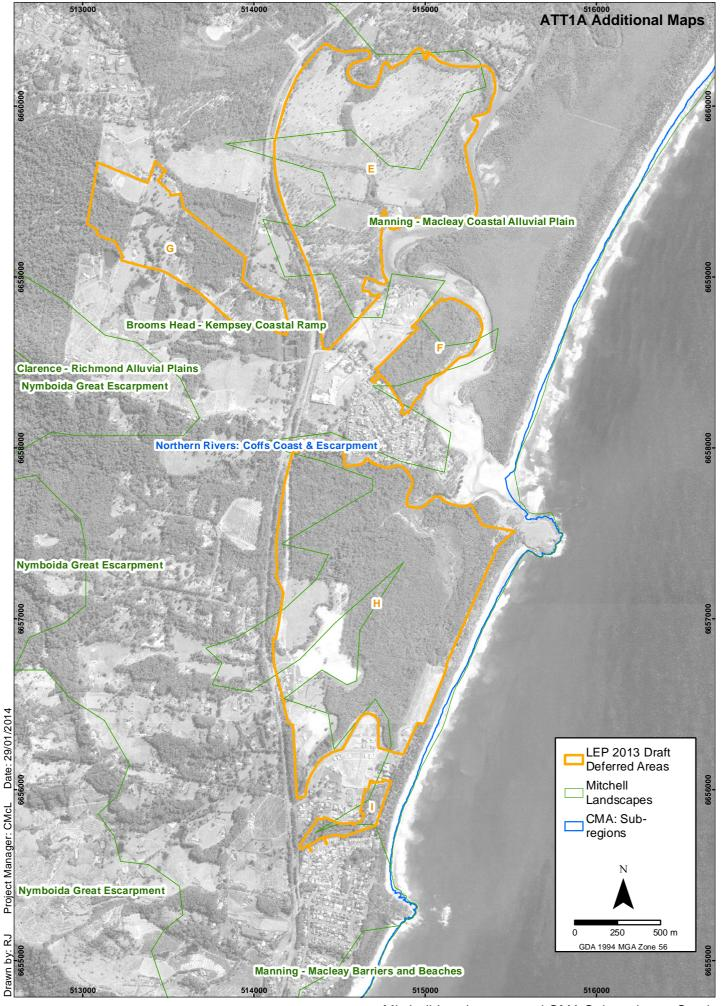


FIGURE 9



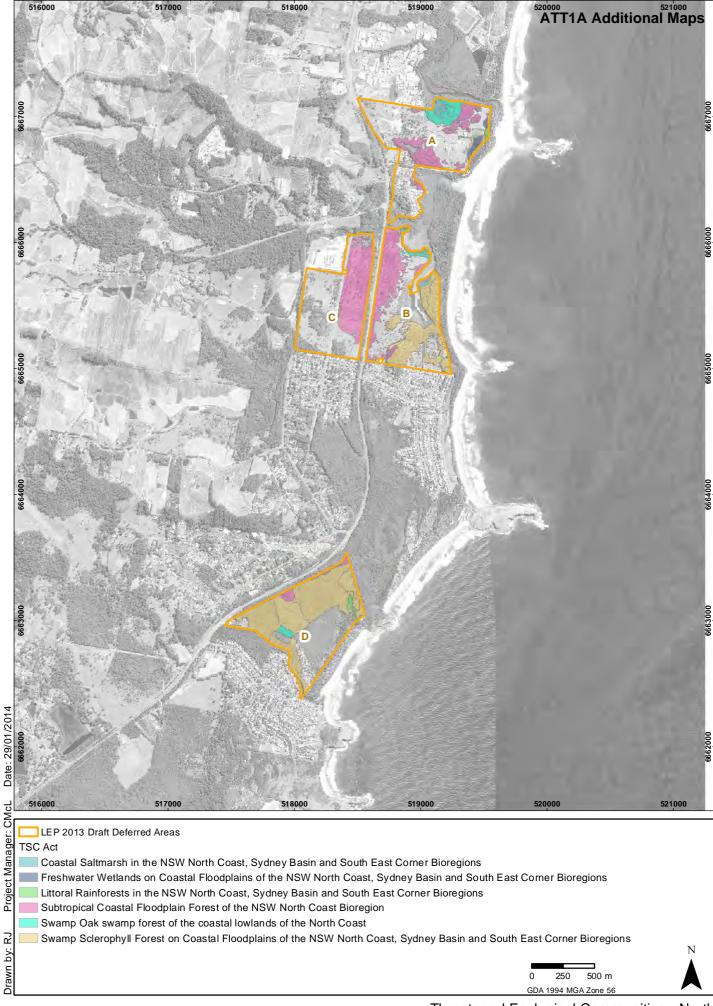
Mitchell Landscapes and CMA Sub-regions - North Coffs Harbour LEP Deferred Areas Local Environmental Study





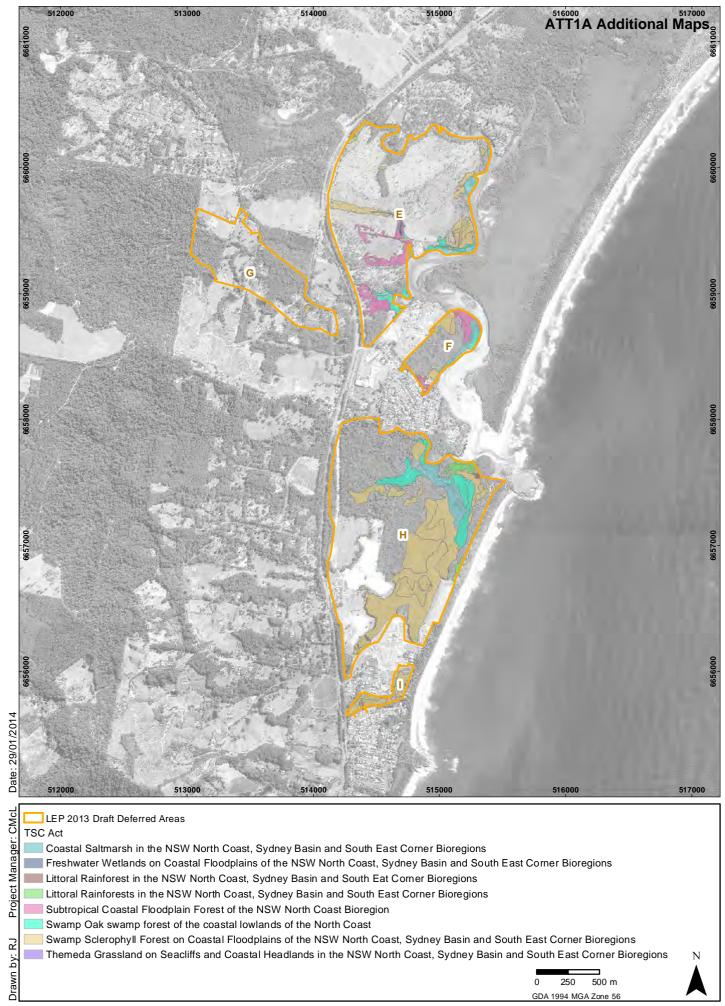
Mitchell Landscapes and CMA Sub-regions - South





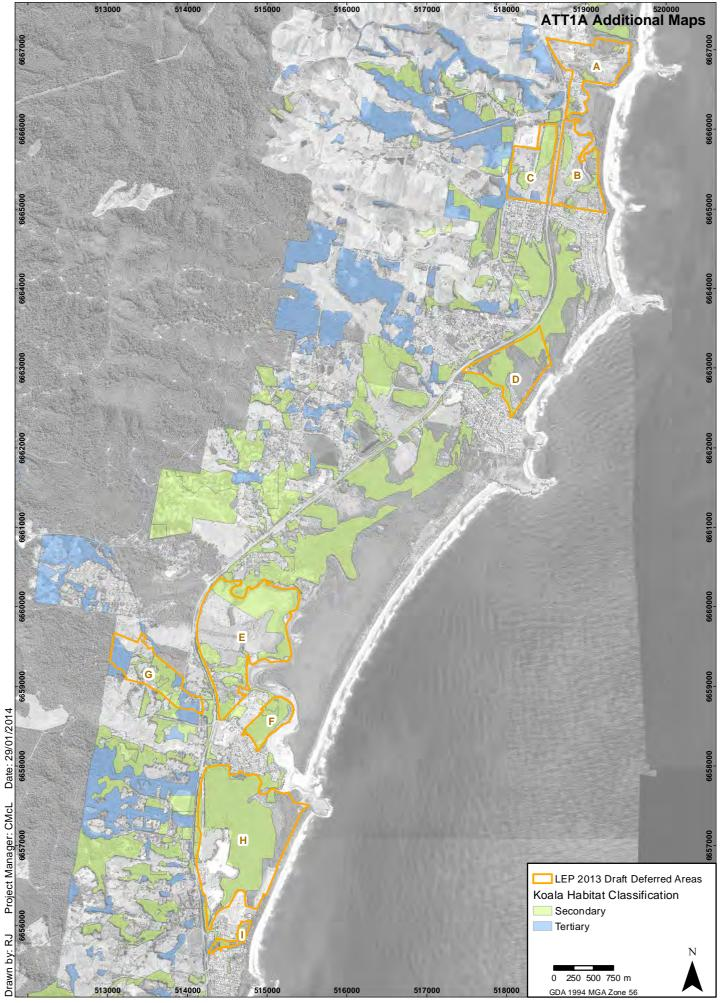
Threatened Ecological Communities - North





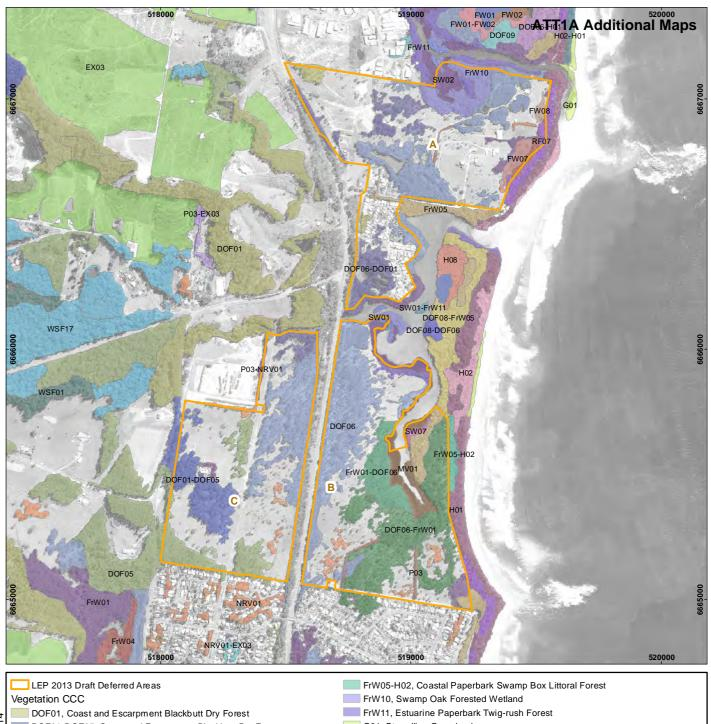
Threatened Ecological Communities - South





Koala Habitat Classification (CCC 2013)

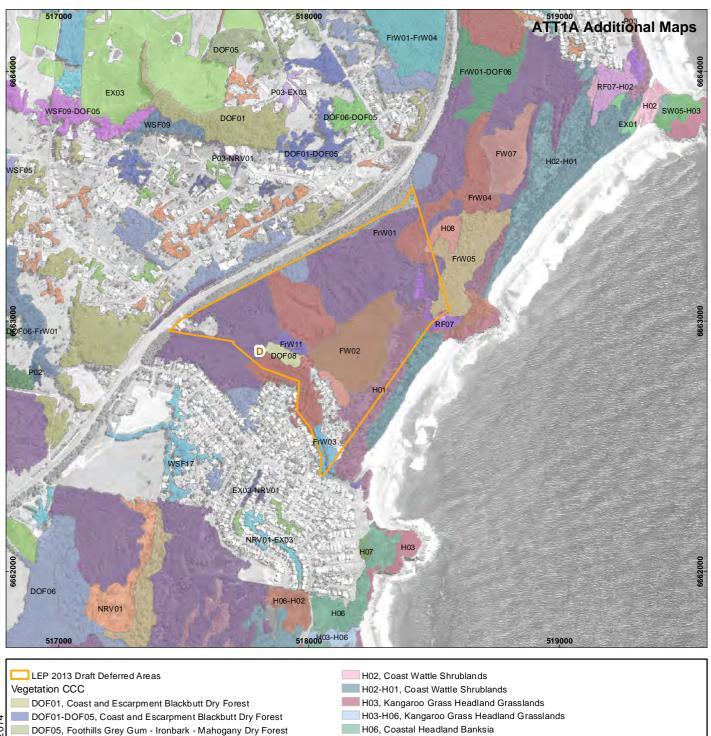






Existing Vegetation Mapping - Areas A, B & C

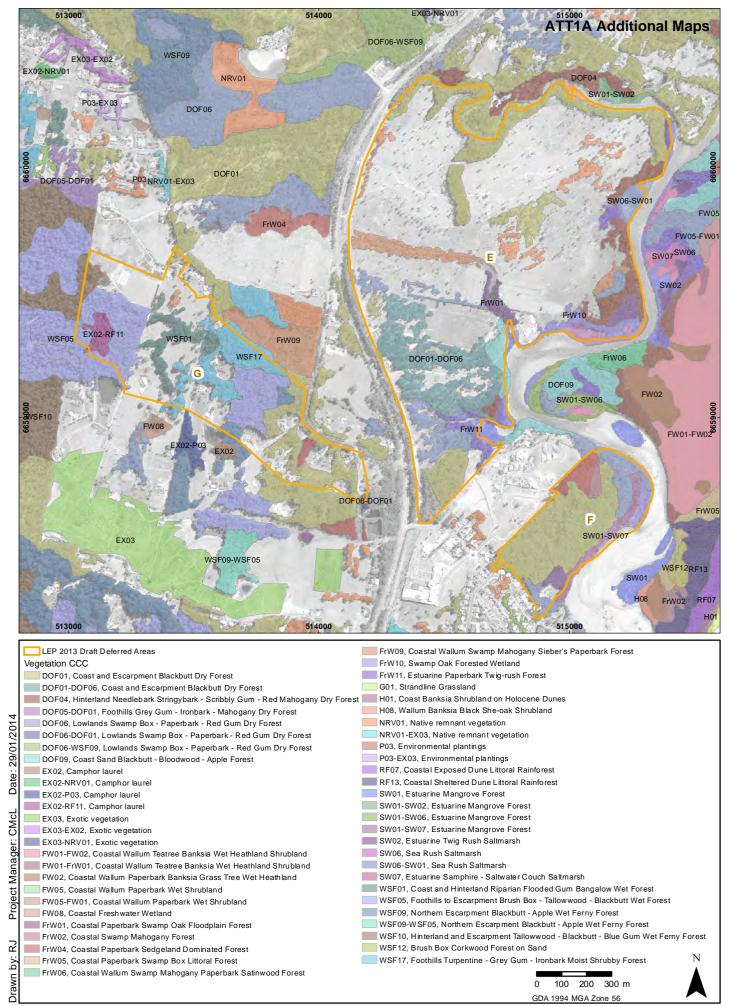






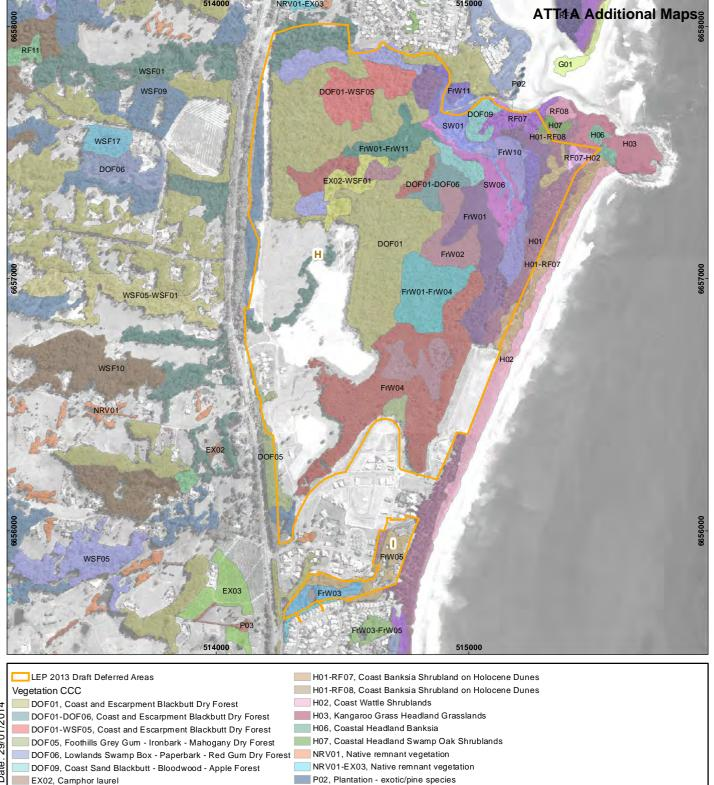
Existing Vegetation Mapping - Area D





Existing Vegetation Mapping - Areas E, F & G

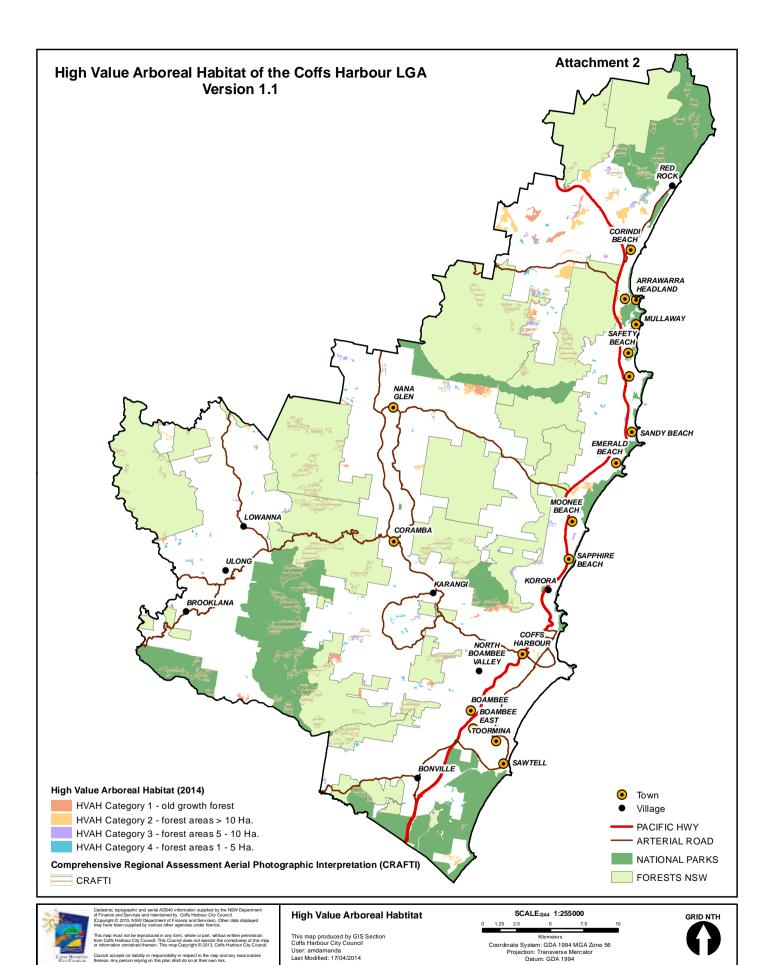






Existing Vegetation Mapping - Areas H & I





Our Ref. Coffs Old Growth Mapping A4 20131128

ATT1A Additional Maps